

## AGENDA SUPPLEMENT (1)

Meeting: Strategic Planning Committee

Place: Council Chamber - County Hall, Bythesea Road, Trowbridge, BA14 8JN

Date: Wednesday 16 August 2023

Time: 10.30 am

The Agenda for the above meeting was published on 8 August 2023. Additional documents are now available and are attached to this Agenda Supplement.

Please direct any enquiries on this Agenda to Tara Hunt of Democratic Services, County Hall, Bythesea Road, Trowbridge, direct line 01225 718352 or email <a href="mailto:tara.hunt@wiltshire.gov.uk">tara.hunt@wiltshire.gov.uk</a>

Press enquiries to Communications on direct lines (01225)713114/713115.

This Agenda and all the documents referred to within it are available on the Council's website at www.wiltshire.gov.uk

Planning Applications (Pages 3 - 34)

DATE OF PUBLICATION: 14 August 2023





# Strategic Planning Committee

16<sup>th</sup> August 2023

#### 7) 20/08618/FUL - Land west of A429 (Crudwell Road), North of Malmesbury, Wiltshire

Installation of a solar farm comprising ground mounted solar PV panels with a generating capacity of up to 49.9MW, including mounting system, battery storage units, inverters, underground cabling, stock proof fence, CCTV, internal tracks and associated infrastructure, landscaping and environmental enhancements for a temporary period of 40 years and a permanent grid connection hub.

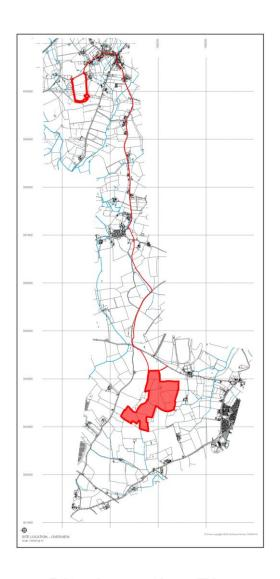
#### **Recommendation: Approve with conditions**





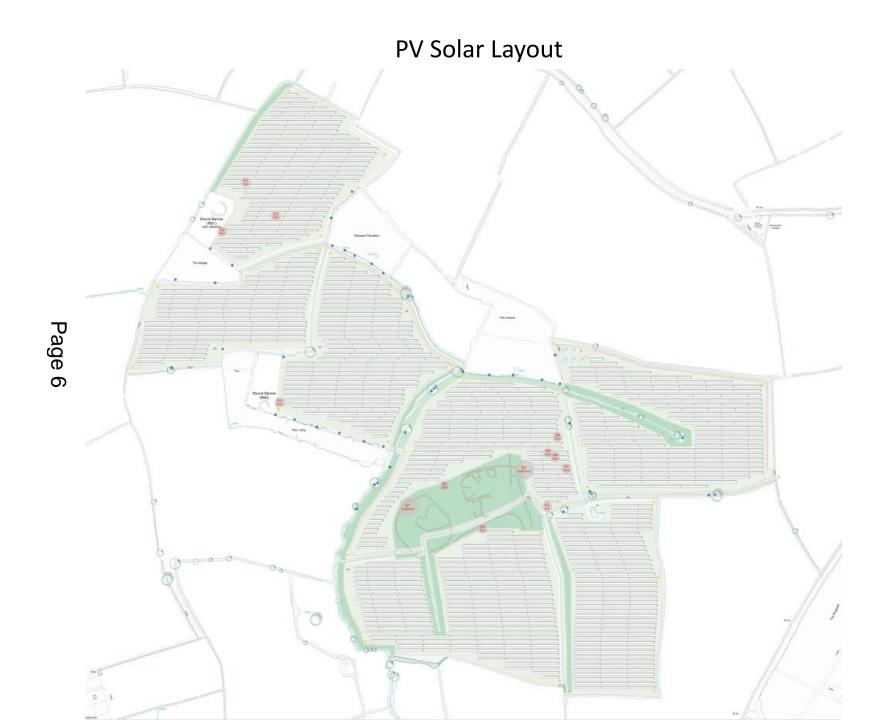


Aerial Photography



Site Location Plan

Aerial Photography



#### Image of typical solar panels on site and stock proof fencing




Page 7

#### **Grid Connection Layout**



#### Example image of grid connection infrastructure



#### **Ecology**



#### Context photographs



Context Photograph A: View from a footpath to the northwest of Brokenborough looking northeast towards the main solar farm sits



Context Photograph B: View from a local road to the south of Newton House looking southeast towards the main solar farm site

#### Context photographs



Context Photograph WC C north: View from a the Fosse Way byway looking southeast towards the main solar farm sit



Context Photograph WC D north second view: View from the Fosse Way byway looking southeast towards the main solar farm sit

**LVIA Viewpoints** Tidling Corner Oaksey Upper Lyngrove 108 Old V Flisteridge Flisteride Wood a Farm Copse Page Farm y---Uppel ည Cotswolds AONB Public Rights Of Way ----- Footpath Bridleway +++ Byway --- Restricted Byway Monarch's Way · · · · Palladian Way National Cycle Routes Zone of Theoretical Visibility Screening from buildings and veget Small part of solar farm vi Moderate part of solar fan Majority of solar farm visit Screening features included: Vegetation (height from Li Buildings (modelled at 7m Viewpoint locations Context Views

#### Viewpoints 1 and 2



#### Viewpoints 3 and 4



OS reference: E393369 N188642 Ground level: 94m AOD

Horizontal field of view: 90° (cylindrical projection) Vertical field of view: 27° Enlargement factor: 95%

Correct printed image size: 820 x 260mm Camera: EOS 5D Mk III 50mm (Canon EF 50mm f/1.8)

Five Lanes Collect

### Viewpoints 5 and 6



#### Viewpoints 7 and 8



Viewpoint information: OS reference: E399765 N19 Ground level: 119m AOD Horizontal field of view: 90° (cylindrical proj Vertical field of view: 27° Enlargement factor: 96%

Projectino. TC22031 June 2022

Viewpoint 08 - Grid connection site:
View from a bridleway on the east edge of

Five Lane Sola Five Lanes

## Viewpoint 8 – grid connection

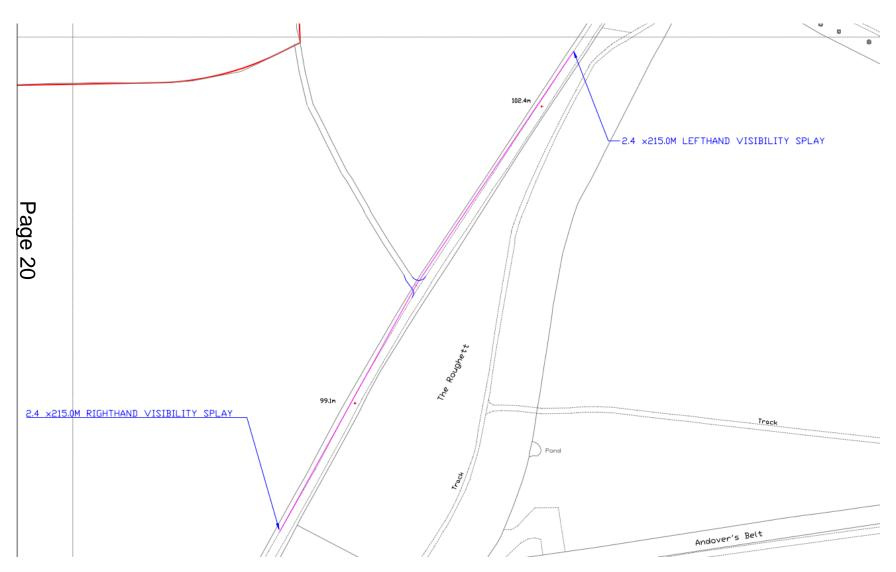


#### Highways access and construction traffic route

Figure 4.2: Proposed Construction Traffic Routeing Cirencester

Data CC-By-SA by OpenStreetMay

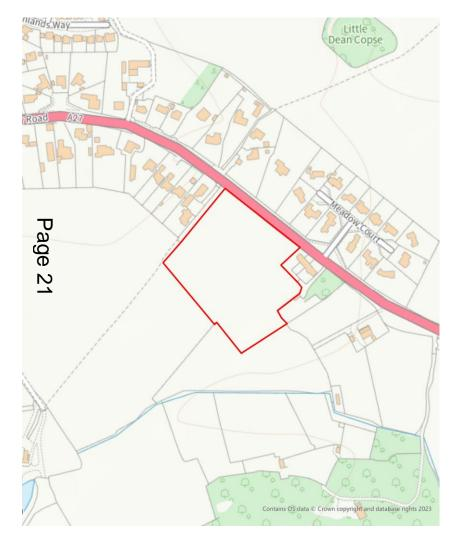
#### **Visibility Splays**



#### 8) PL/2022/09532 - Land at Romsey Road, Whiteparish, Salisbury, Wiltshire

Outline application (all matters reserved except external access) for a residential development of up to 25 dwellings with access to Romsey Road, parking, open space, landscaping and drainage.

Recommendation: Approve, with conditions, subject to S106 Agreement

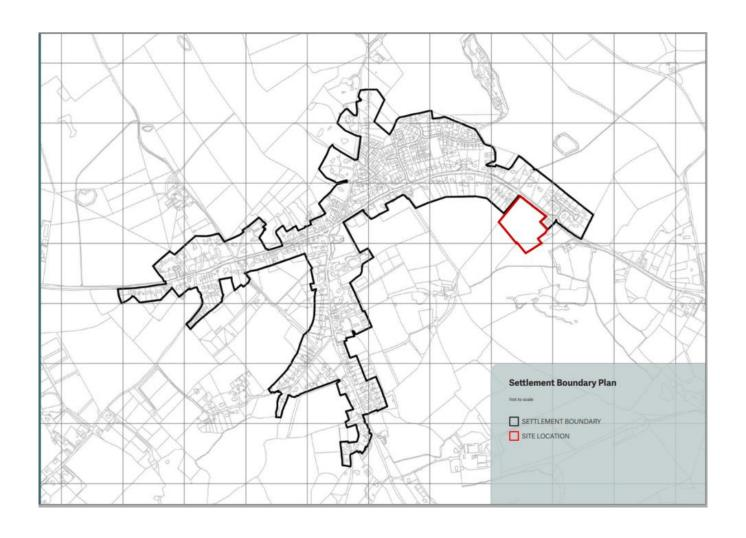




Site Location Plan

Aerial Photography

#### **Current Settlement Boundary for Whiteparish**



#### Aerial photograph showing location of photos on next two slides



#### Photos 1 - 3




#### Photos 4 - 6



Photos showing properties that boarder the site

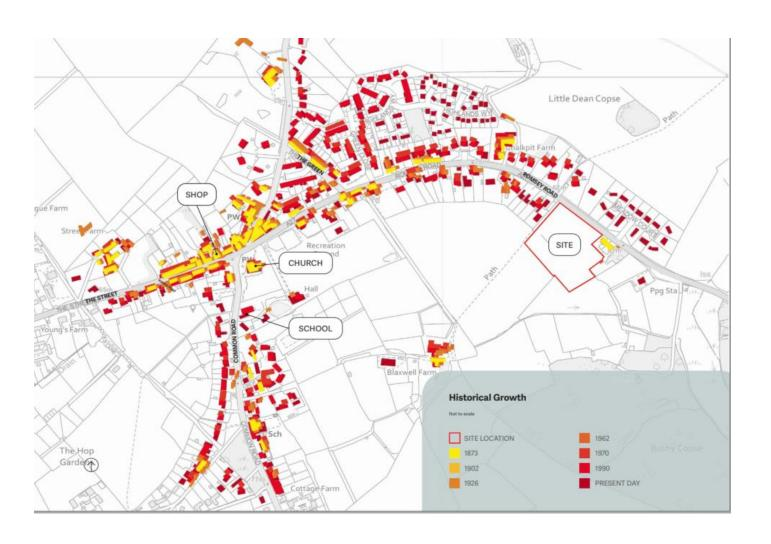
## View of Romsey Road when travelling east out of the village. Proposed new access location shown by arrow



Approaching the village from the east, with Bushey Cottages on the left and the access to Meadow Court on the right. The approximate location of the proposed site access is shown with the arrow.



# Plan showing how the village has developed since the 19<sup>th</sup> Centurary



#### Site Assessment Plan



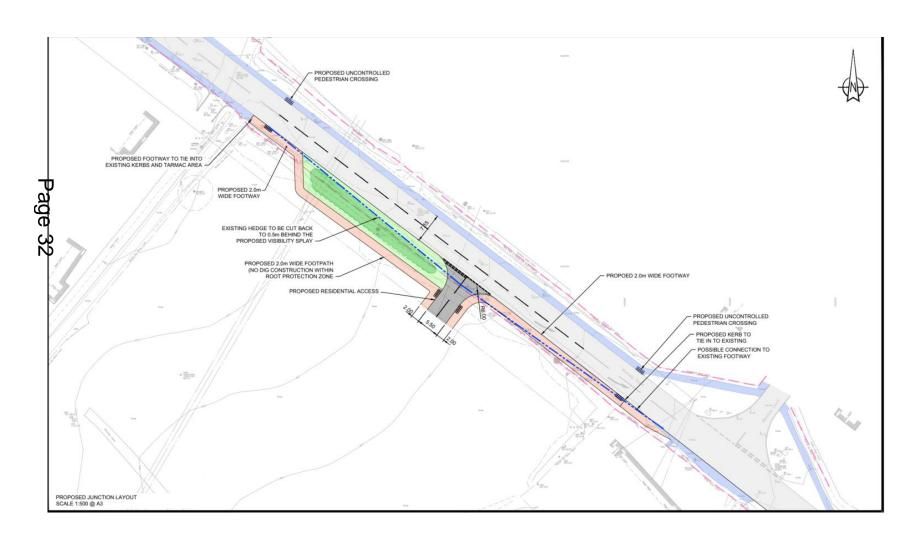
#### Illustrative Master Plan



#### Indicative schedule of accommodation mix



#### Proposed access details





# Strategic Planning Committee

16<sup>th</sup> August 2023

This page is intentionally left blank